



# REGIONALSPECIALISED METEOROLOGICALCENTRE-TROPICALCYCLONES,NEW DELHI TROPICAL CYCLONE ADVISORY

### **DEMS-RSMCSPECIAL TROPICAL CYCLONES NEW DELHI DATED 13.06.2023**

FROM: RSMC -TROPICAL CYCLONES, NEW DELHI

TO: STORM WARNING CENTRE, NAYPYI TAW (MYANMAR)
STORM WARNING CENTRE, BANGKOK (THAILAND)
STORM WARNING CENTRE, COLOMBO (SRILANKA)
STORM WARNING CENTRE, DHAKA (BANGLADESH)
STORM WARNING CENTRE, KARACHI (PAKISTAN)
METEOROLOGICAL OFFICE, MALE (MALDIVES)

OMAN METEOROLOGICAL DEPARTMENT, MUSCAT (THROUGH RTH JEDDAH)

YEMEN METEOROLOGICAL SERVICES, REPUBLIC OF YEMEN (THROUGH RTH JEDDAH)

NATIONAL CENTRE FOR METEOROLOGY, UAE (THROUGH RTH JEDDAH)

PRESIDENCY OF METEOROLOGY AND ENVIRONMENT, SAUDI ARABIA (THROUGH RTH JEDDAH)

IRAN METEOROLOGICAL ORGANISATION, (THROUGH RTH JEDDAH)

QATAR METEOROLOGICAL DEPARTMENT (THROUGH RTH JEDDAH)

TROPICAL CYCLONE ADVISORY NO. 56 FOR NORTH INDIAN OCEAN (THE BAY OF BENGAL AND ARABIAN SEA) VALID FOR NEXT 120 HOURS ISSUED AT 1200 UTC OF 13.06.2023 BASED ON 0900 UTC OF 13.06.2023

SUB: VERY SEVERE CYCLONIC STORM "BIPARJOY" (PRONOUNCED AS "BIPORJOY") OVER NORTHEAST ARABIAN SEA (CYCLONE WARNING FOR SAURASHTRA & KUTCH COASTS (ORANGE MESSAGE))

THE VERY SEVERE CYCLONIC STORM "BIPARJOY" (PRONOUNCED AS "BIPORJOY") OVER NORTHEAST ARABIAN SEA MOVED NEARLY NORTHWESTWARDS WITH A SPEED OF 8 KMPH DURING PAST 6-HOURS AND LAY CENTERED AT 0900 UTC OF TODAY, THE 13TH JUNE, 2023 OVER THE SAME REGION NEAR LATITUDE 21.1°N AND LONGITUDE 66.5°E, ABOUT 300 KM WEST-SOUTHWEST OF DEVBHUMI DWARKA (42731), 330 KM WEST OF PORBANDAR (42830), 320 KM SOUTHWEST OF JAKHAU PORT (GUJARAT), 340 KM SOUTHWEST OF NALIYA (42631) AND 430 KM SOUTH OF KARACHI (PAKISTAN, 41780).

IT IS VERY LIKELY TO MOVE NEARLY NORTHWARDS TILL 13TH MIDNIGHT, THEN MOVE NORTH-NORTHEASTWARDS AND CROSS SAURASHTRA & KUTCH AND ADJOINING PAKISTAN COASTS BETWEEN MANDVI (GUJARAT, 42929) AND KARACHI (PAKISTAN, 41780) NEAR JAKHAU PORT (GUJARAT) AROUND 1200 UTC OF 15TH JUNE AS A VERY SEVERE CYCLONIC STORM WITH MAXIMUM SUSTAINED WIND SPEED OF 125-135 KMPH GUSTING TO 150 KMPH.

## Forecast track and intensity are given below:

Date/Time(UTC)	Position (Lat. ⁰N/ long. ⁰E)	Maximum sustained surface wind speed (Kmph)	Category of cyclonic disturbance
13.06.23/0900	21.1/66.5	150-160 Gusting To 180	Very Severe Cyclonic Storm
13.06.23/1200	21.4/66.6	145-155 Gusting To 170	Very Severe Cyclonic Storm
13.06.23/1800	21.7/66.7	140-150 Gusting To 165	Very Severe Cyclonic Storm
14.06.23/0000	22.0/67.0	135-145 Gusting To 160	Very Severe Cyclonic Storm

14.06.23/0600	22.3/67.3	135-145 Gusting To 160	Very Severe Cyclonic Storm
14.06.23/1800	22.7/67.7	130-140 Gusting To 155	Very Severe Cyclonic Storm
15.06.23/0600	23.2/68.2	125-135 Gusting To 150	Very Severe Cyclonic Storm
15.06.23/1800	23.6/68.6	105-115 Gusting To 125	Very Severe Cyclonic Storm
16.06.23/0600	24.1/69.3	70-80 Gusting To 90	Cyclonic Storm
16.06.23/1800	24.5/70.2	40-50 Gusting To 60	Depression

AS PER INSAT 3D IMAGERY INTENSITY OF THE SYSTEM IS T4.5. CLOUDS ARE ORGANISED IN CENTRAL DENSE OVERCAST PATTERN. ASSOCIATED BROKEN LOW AND MEDIUM CLOUDS WITH EMBEDDED INTENSE TO VERY INTENSE CONVECTION LAY OVER CENTRAL AND ADJOINING NORTH ARABIAN SEA BETWEEN LATITUDE 17.5°N & 23.0°N AND LONGITUDE 61.5°E & 69.0°E. MINIMUM CLOUD TOP TEMPERATURE IS MINUS 93°C. CLOUDS ARE ORIENTED IN SOUTH-SOUTHWEST TO NORTH-NORTHEAST. IN ASSOCIATION WITH THE OUTER BAND, CONVECTIVE CLOUDS ARE COVERING COASTAL DISTRICTS OF SAURASHTRA AND KUTCH, EXTENDING FROM DEVBHUMI DWARKA DISTRICT TO KUTCH DISTRICT.

ASSOCIATED MAXIMUM SUSTAINED WIND SPEED IS 85 KNOTS GUSTING TO 95 KNOTS. THE ESTIMATED CENTRAL PRESSURE IS 970 HPA. THE PRESSURE HAS FALLEN ALONG SAURASHTRA AND KUTCH COASTS BY ABOUT 1-2 HPA DURING PAST 24 HOURS, ENDING AT 0900 UTC OF TODAY. SEA CONDITION IS LIKELY TO BE PHENOMENAL OVER NORTHEAST AND ADJOINING EASTCENTRAL ARABIAN SEA.

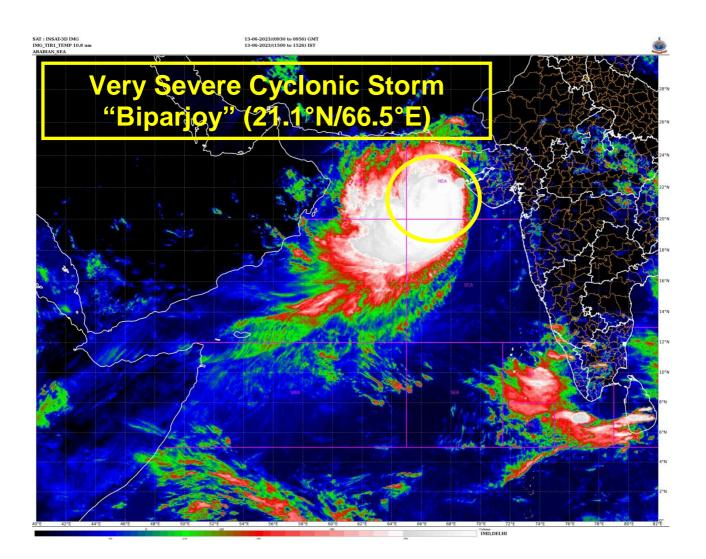
#### **REMARKS:**

SEA SURFACE TEMPERATURE IS AROUND 29-30°C OVER EASTCENTRAL AND ADJOINING NORTHEAST ARABIAN SEA AND IS HIGHER 30-31°C OVER NORTHEAST ARABIAN SEA AND ALONG & OFF SAURASHTRA COAST. THE LOW LEVEL VORTICITY IS AROUND 300X10°S¹ TO THE SOUTH-SOUTHWEST OF THE SYSTEM CENTRE AND IS NORTHEAST ORIENTED. LOW LEVEL CONVERGENCE IS ABOUT 30X10°S¹ TO THE SOUTHWEST OF THE SYSTEM CENTRE AND UPPER LEVEL DIVERGENCE IS ABOUT 20X10°5 S¹ TO THE SOUTH OF SYSTEM CENTRE WIND SHEAR IS HIGH (20-25 KNOTS) OVER SYSTEM AREA AND IS DECREASING TO 05-15 KNOTS ALONG THE FORECAST TRACK. CURRENTLY, THE SYSTEM IS TRACKING NORTHWESTWARD ALONG THE WESTERN PERIPHERY OF A SUB-TROPICAL RIDGE LOCATED ALONG 22 DEG N IN ASSOCIATION WITH AN ANTICYCLONIC CIRCULATION LOCATED OVER CENTRAL INDIA, AND IS BEING STEERED BY ITS MIDDLE AND UPPER LEVELS SOUTHEASTERLY WINDS. AS, THE CYCLONE WILL CROSS THE RIDGE LOCATION, IT WILL EXHIBIT NORTH-NORTHEASTWARDS MOVEMENT. AS THE SYSTEM WILL APPROACH COAST, IT IS LIKELY TO EXPERIENCE LOWER OCEAN THERMAL ENERGY (40-50 KJ/CM²) AND DECREASE IN MIDDLE LEVEL HUMIDITY DUE TO DRY COLD AIR INTRUSION.

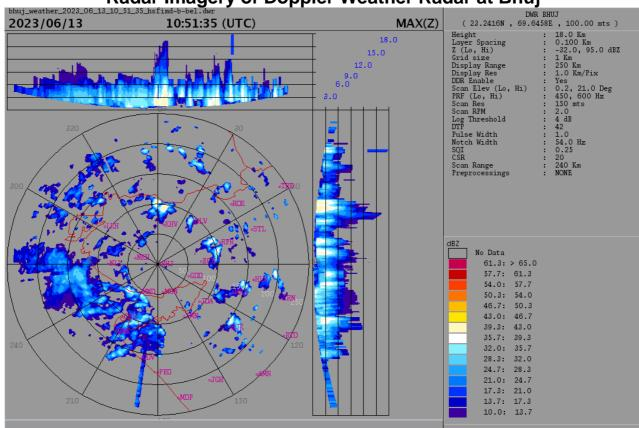
LATEST GUIDANCE FROM VARIOUS MODELS (NCUM-G, NCUM-R, ECMWF, IMD HWRF, VARIOUS IMD MME SYSTEMS) IS CONVERGING AND ALL OF THESE ARE INDICATING INTIAL NEAR NORTHWARDS MOVEMENT FOLLOWED BY GRADUAL NORTH-NORTHEASTWARDS MOVEMENT TOWARDS SAURASHTRA & KUTCH AND ADJOINING PAKISTAN COASTS. ONLY IMD GFS AND NCEP GFS ARE INDICATING CROSSING OVER ADJOINING PAKISTAN COAST. THE LANDFALL TIME IS VARYING BETWEEN 0900 UTC TO 1800 UTC OF 15<sup>TH</sup> JUNE AND LANDFALL POINT IS VARYING BETWEEN LONGITUDE 67.5E AND 68.5E EXCEPT (IMD GFS, NCEP GFS).

CONSIDERING ALL THE ABOVE, TC BIPARJOY IS VERY LIKELY TO MOVE NEARLY NORTHWARDS TILL 13TH MIDNIGHT, THEN MOVE NORTH-NORTHEASTWARDS AND CROSS SAURASHTRA & KUTCH AND ADJOINING PAKISTAN COASTS BETWEEN MANDVI (42929) AND KARACHI (41780) NEAR JAKHAU PORT (GUJARAT) AROUND 1200 UTC OF 15TH JUNE AS A VERY SEVERE CYCLONIC STORM WITH MAXIMUM SUSTAINED WIND SPEED OF 125-135 KMPH GUSTING TO 150 KMPH.

M SHARMA SCIENTIST D RSMC NEW DELHI

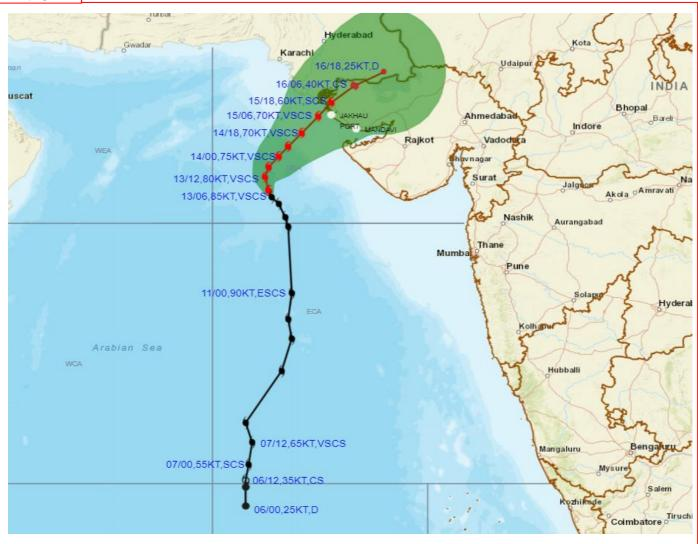


Radar Imagery of Doppler Weather Radar at Bhuj





OBSERVED AND FORECAST TRACK ALONGWITH CONE OF UNCERTAINITY OF VERY SEVERE CYCLONIC STORM "BIPARJOY" OVER NORTHEAST ARABIAN SEA BASED ON 0600 UTC (1130 IST) OF 13<sup>TH</sup> JUNE 2023.



DATE/TIME IN UTC IST=UTC + 0530

L: LOW PRESSURE AREA

WML: WELL MARKED LOW PRESSURE AREA

D: DEPRESSION (17-27 KT)


DD: DEEP DEPRESSION (28-33 KT) CS: CYCLONIC STORM (34-47 KT)

SCS: SEVERE CYCLONIC STORM (48-63KT)

VSCS: VERY SEVERE CYCLONIC STORM (64-89 KT)

ESCS: EXTREMELY SEVERE CYCLONIC STORM (90-119 KT)

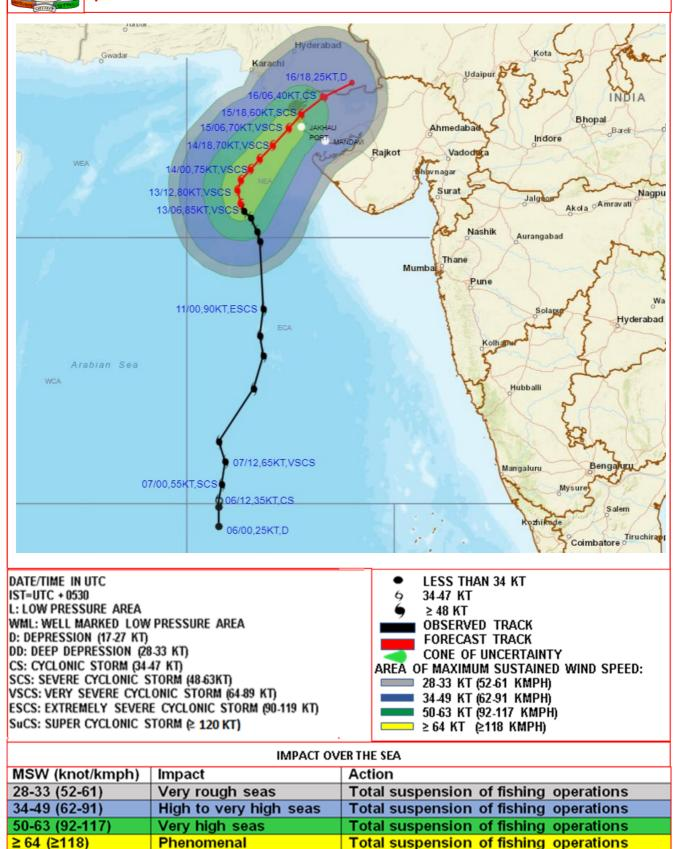
SuCS: SUPER CYCLONIC STORM € 120 KT)



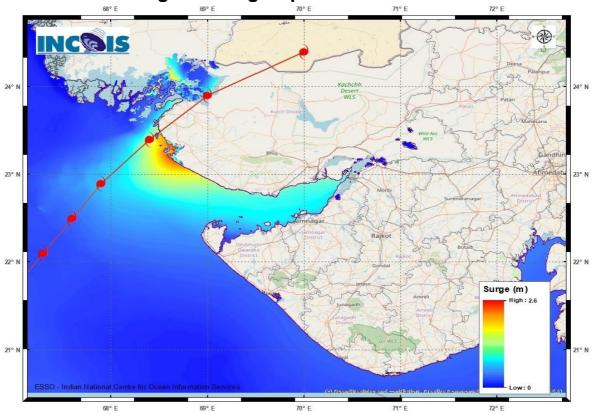
Forecast	DISTANCE(KM) AND DIRECTION FROM STATIONS				
Date and Time	PORBANDAR	DWARKA	JAKHAU PORT	NALIYA	KARACHI AIRPORT
14.06.23/0600	250, WNW	180, W	160, SW	190, SW	280, S
15.06.23/0600	230, NW	130, NW	50, W	70, W	220, SSE
16.06.23/0600	280, N	190, N	120, NE	110, NNE	240, ESE



OBSERVED AND FORECAST TRACK ALONGWITH QUADRANT WIND DISTRIBUTION OF VERY SEVERE CYCLONIC STORM "BIPARJOY" OVER NORTHEAST ARABIAN SEA BASED ON 0600 UTC (1130 IST) OF 13<sup>TH</sup> JUNE 2023.



# **Storm Surge Warning Map based on Forecast Track**



Astronomical Tide on 15 <sup>th</sup> June 2023					
Station	Time (IST)	Height (m)			
Porbandar	09:37	2.61			
Navlakhi	13:38	7.54			
OKHA	11:36	3.74			
DEENDAYAL PORT (KANDLA)	13:02	6.79			

